


Presentation Objectives

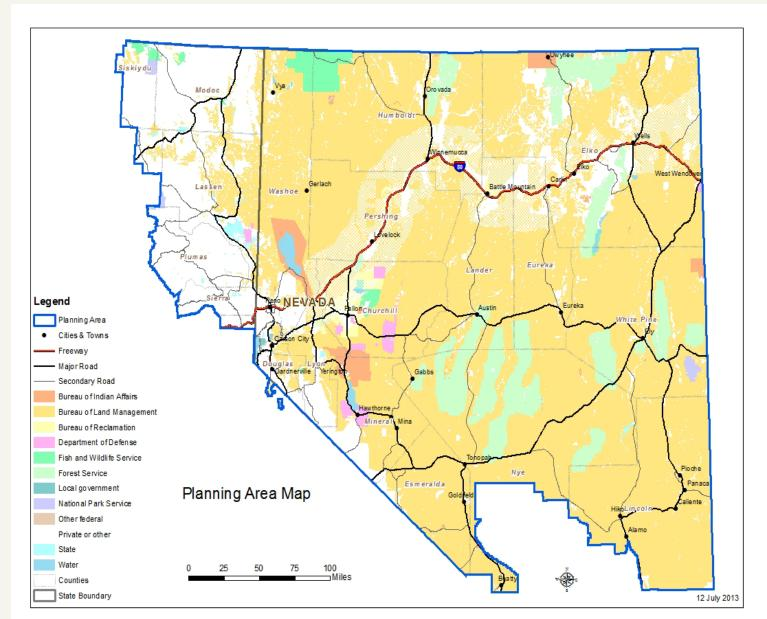
 Update regarding the status of the Land Use Plan Amendment and EIS

 Provide information regarding the 'range of actions' being considered in the EIS



Service

Planning Area





Summary of Planning History

- Notice of Intent Issued December 2011
- BLM/FS identified Priority and General Habitat based on Nevada Department of Wildlife categorization-March 2012
- Scoping Summary Document Issued May 2012
- Cooperating Agencies Sign MOU
 - Federal- 5 Agencies
 - State Agencies-Nevada-3/California 1
 - Counties-Nevada-9/California-2
 - Four Tribal Governments



Planning History (Continued)

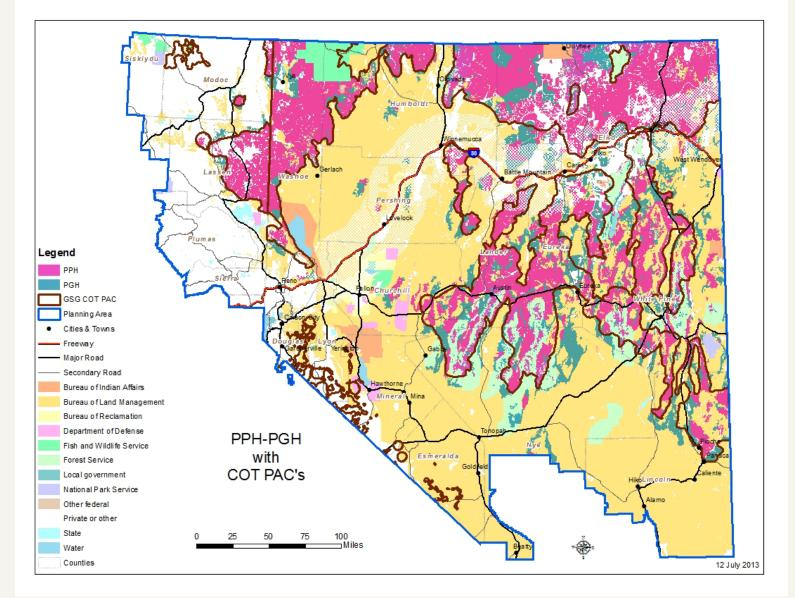
- Cooperating Agencies Review BLM/FS Alternative - March 2013
- Cooperating Agencies Review Administrative Draft - June 2013
- Regional IDT recommended submitting ADEIS to WO - July 15, 2013
- Regional Management Team reviewed EIS and recommended submittal to WO – July 22, 2013
- ADEIS at WO for review with comments due to ID Team August 12



Service



Greater Sage-Grouse Habitat (PPH and PGH)

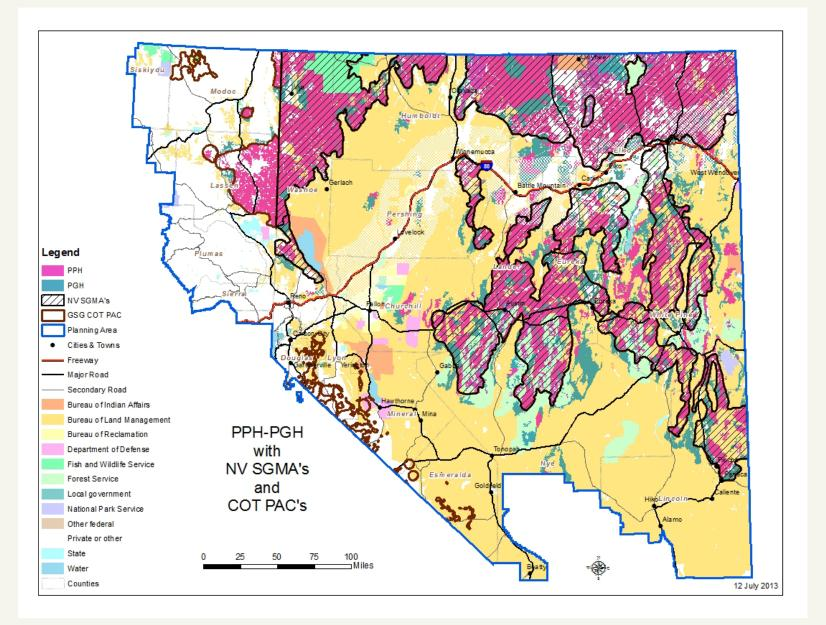




ervice



Greater Sage-Grouse Habitat- State (Occupied, Suitable, Potential and Non-Habitat)







Purpose and Need

Purpose and Need


- —To identify and incorporate appropriate conservation measures in Land Use Plans to conserve, enhance, and restore Greater Sage-Grouse habitat by reducing, eliminating, or minimizing threats to that habitat.
- Threats identified in U. S. Fish and Wildlife Service 2010
 Findings and their Conservation Objectives Report (COT)
 2012





Alternatives

- Six alternatives including
 - Current management (No Action)
 - Nevada State Alternative included in the range of alternatives considered in detail
 - —Two citizen based alternatives
 - —BLM/Forest Service developed alternative
 - —Science based alternative



Threats

Population	% Chance <500 Birds/200 Males in 2107	Isolated/Small Size	Sagebrush Elimination	Agriculture Conversion	Fire	Conifers	Weeds/Annual Grasses	Energy	Mining	Infrastructure	Grazing	Free-Roaming Equids	Recreation Urbanization	Urbanization
Management Zone III														
Northwest Interior (NV)	ND	Υ	N	N	Υ	N	Υ	U	Υ	Υ	Υ	Υ	Υ	N
Southern Great Basin(NV Portion)	78.0	L	L	L	Υ	Υ	Υ	L	L	Υ	Y	Y	Υ	N
Quinn Canyon Range (NV)	ND	Υ	N	N	Υ	Υ	Υ	N	N	Υ	Υ	Υ	Υ	N
Management Zone IV														
Northern Great Basin	99.7	N	L	L	Υ	Υ	Υ	L	L	Υ	Υ	L	Υ	Υ
Management Zone V														
Warm Springs Valley (NV)	ND	Υ	N	Υ	Υ	Υ	Υ	Υ	N	Υ	Υ	Υ	Υ	Υ
Western Great Basin (OR, CA, NV)	99.1	N	L	L	Υ	Υ	Υ	L	L	L	Y	Y	U	N


Threats are characterized as: Y = threat is present and widespread, L = threat present but localized, N = threat is not known to be present and U = unknown.





Range Of Management Actions within Alternatives

- Habitat Identification (acres)
 - 12.7 million Priority
 - 5.0 million General
- Thresholds of Disturbance
 - Ranges from 5% to 0%
 - "No Unmitigated Loss"
- Right-of-Way
 - Exclusion
 - Avoidance
 - Avoidance with Required Design Features (RDF)
- Leasable Minerals
 - Closed
 - No Surface Occupancy (NSO)
 - NSO with exceptions
- Livestock
 - No Change
 - Additional Grazing Standard
 - All Livestock removed
 - 25% Reduction
- <u>Travel Management</u>
 - Designation from Open to Limited
- Areas of Critical Environmental Concern (ACEC)
 - No Change to identification of 12.7 million acres
- Renewable Energy
 - Exclusion
 - Avoid with mitigation measures





Cooperating Agency Comments

- Submitted Comments
 - State of Nevada
 - U.S Fish and Wildlife Service, BLM, and Forest Service
 - Modoc, Washoe, Elko, Churchill and Nye Counties
 - Summit Lake Paiute Tribe
- Summary of Comments
 - Edits
 - Requesting Clarification
 - Identifying Contradictions
 - Opinions
 - Requesting Additional Analysis (changes)
- Additional Analysis
 - State Alternative (avoid, minimize and mitigate)





Additions to BL/FS Alternative

- Coordination with Nevada Sagebrush Ecosystem
 Technical Team (Nevada only)
- Nevada Conservation Credit System (Nevada only)
- Implementation of Required Design Features (RFDs) outside mapped PPH/PGH in sage-grouse use areas.
- PGH on boundary of burned PPH will be managed as PPH
- Habitat will be evaluated and adjusted (if necessary) every five years.





Regional IDT Comments

- Provide clarification on application of Management Actions on existing federal highways and state routes.
- Provide a more detail summary of Management Action responding the invasive species (cheat grass).
- Ensure that direction from the National Policy
 Team regarding Fire, Mitigation, Monitoring,
 and Adaptive Management are included in the
 ADEIS.



vice

Questions and Discussion



